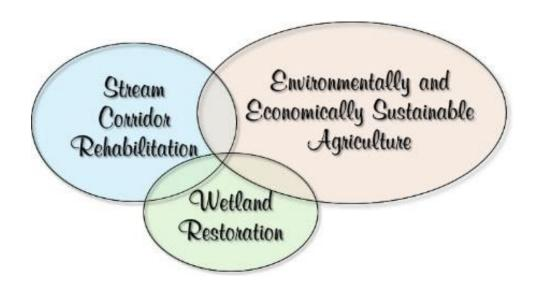


Upper Susquehanna Coalition Mission

- To protect and improve water quality and natural resources in the Upper Susquehanna River Basin through collaboration to meet local needs which ultimately translates into improved water quality at the regional level.
 - 7,500 sq. mile watershed
 - 13,000 mi of roads, 17,000 mi of stream
- ~69% forest, 23% ag



Practices we promote



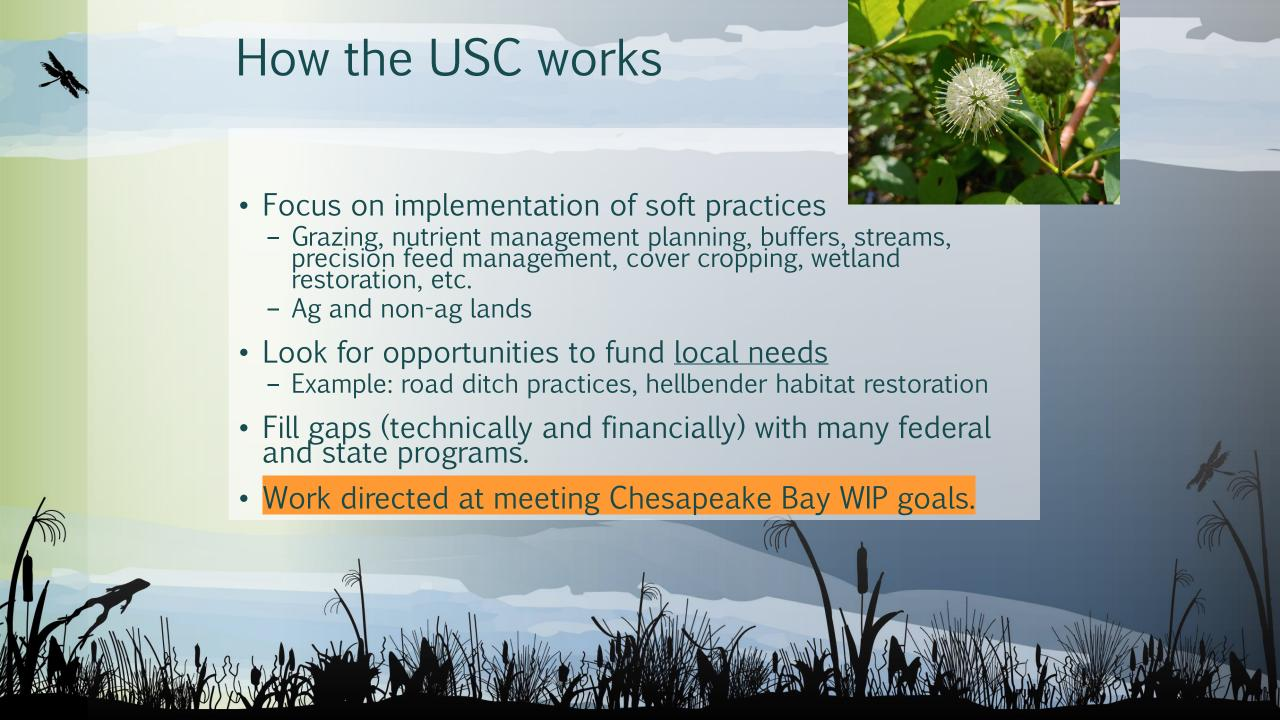



Focus Areas:

Protect and build wetlands and riparian buffers for **habitat** and **water storage capacity.**

Streambank protection and habitat development within both the aquatic and riparian areas. Working with landowners and municipalities.

Focus is **nutrient reduction in our waterways**; we promote riparian buffers, cover cropping, nutrient management, and prescribed grazing.





Associated Practices












- Stream Corridor Restoration (stream bank or in stream work)
- Floodplain reconnection (remove those berms!)
- Upland afforestation (historical ag tree planting)
- Accompany these BMPs with permanent protection through ownership or conservation easement
- Looking for substantial floodplain work, flood storage, reducing peak flows



Chenango Greenways

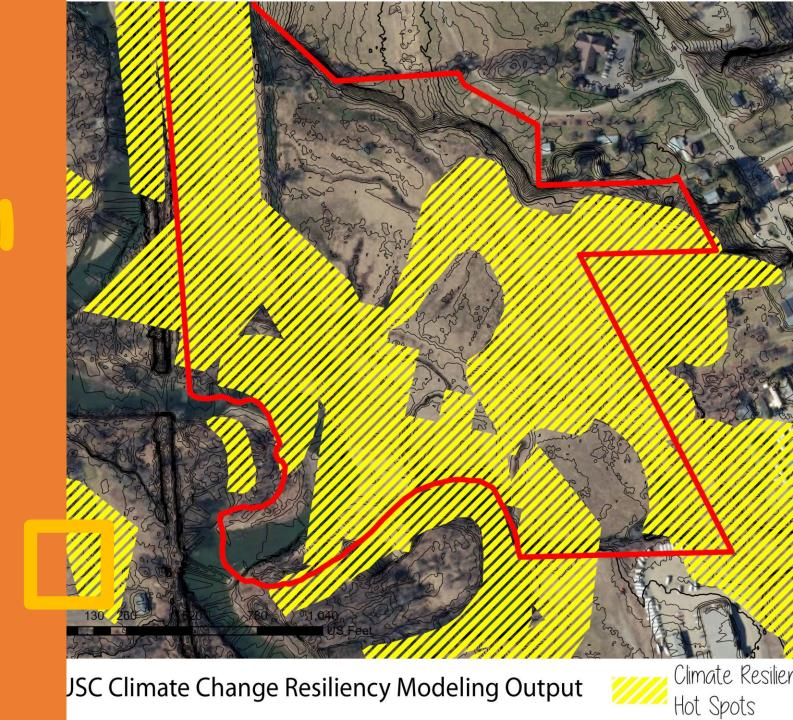






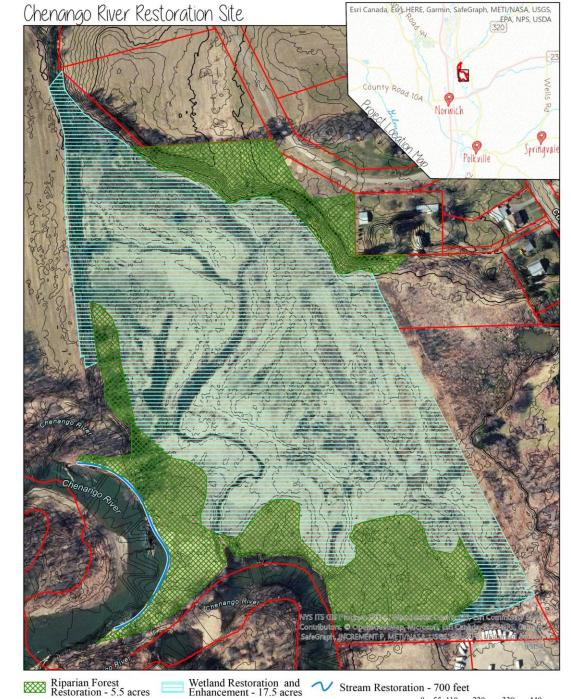
Current conditions

Climate resiliency hot spots



The plan-

- Wetland restoration- ditch plugs and vernal pool creation.
- Toe wood streambank restoration
- Reforest all areas suitable for afforestation



55 110 220 330 44

Birdseye Hollow State Forest: Overview





Partners and specifics

- USC will purchase property, complete restoration, then transferring ownership to Department of Environmental Conservation because of adjacent BHSF continuation.
- Finger Lakes Trail Conference to relocate a half mile portion of the Finger Lakes Trail off of the road and through state property.










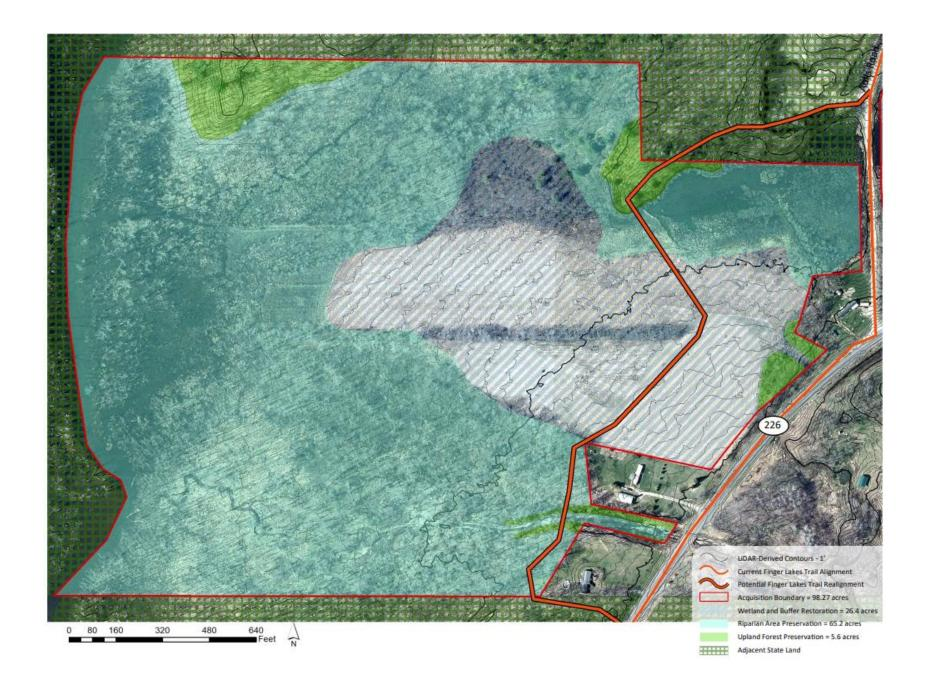
Mud Creek Historic Modifications: West of Aulls Rd





Mud Creek Current Conditions

Overall restoration plan- West side of road







Mud Creek Historic Modifications and Current Conditions: West of Aulls Rd

Restoration Details



Collaborator Roles

- Local organizations geared towards land protection to purchase property and hold easements
 - Finger Lakes Land Trust
 - Otsego Land Trust
 - Chenango Greenways
- Implementor of restoration practices
 - Local Soil and Water Conservation Districts
 - Upper Susquehanna Coalition
 - Building local contractor capacity
- Who else is needed?
 - Local groups to identify properties and opportunity areas
 - Other groups to bring match funding-\$, staff time, equipment.
 - Local stewardship of projects

What are we looking for?

- Larger parcels
- Big restoration component, multiple types of restoration
- Protection of restored components
- Multiple partners or interested groups
- Public access is a plus!



